## Danube River Basin Management Plan -Hydro-morphological pressures and their effects on water ecological status

Dr. Aurora Vasiu

Dr. Graziella Jula

Dr. Andreea Gălie

Dr. Felicia Popovici

Biol. Ruxandra Gârbea

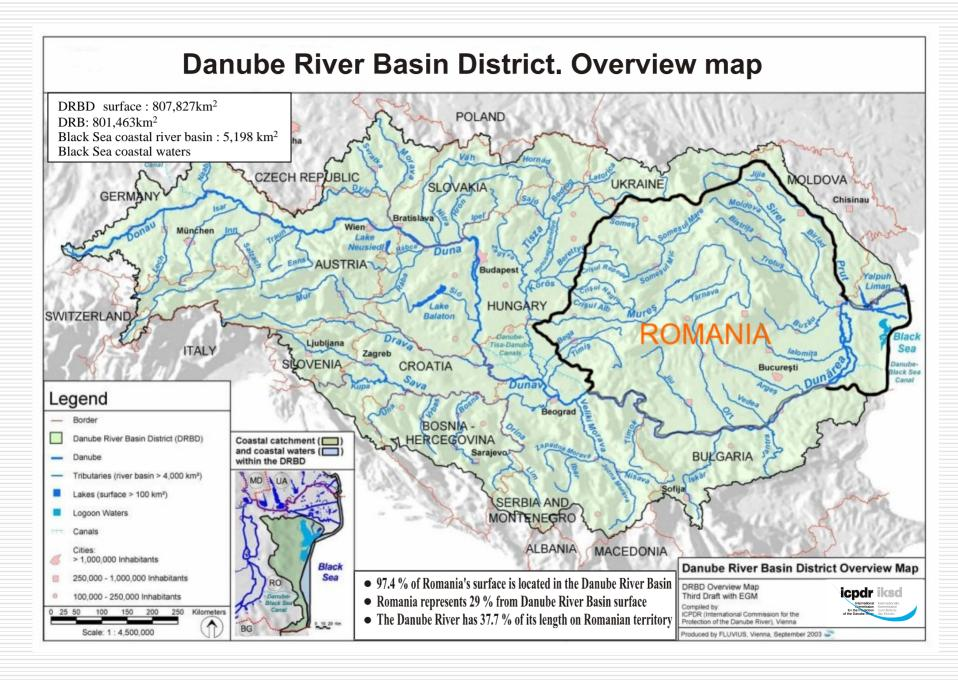
Geogr. Ramona Curelea

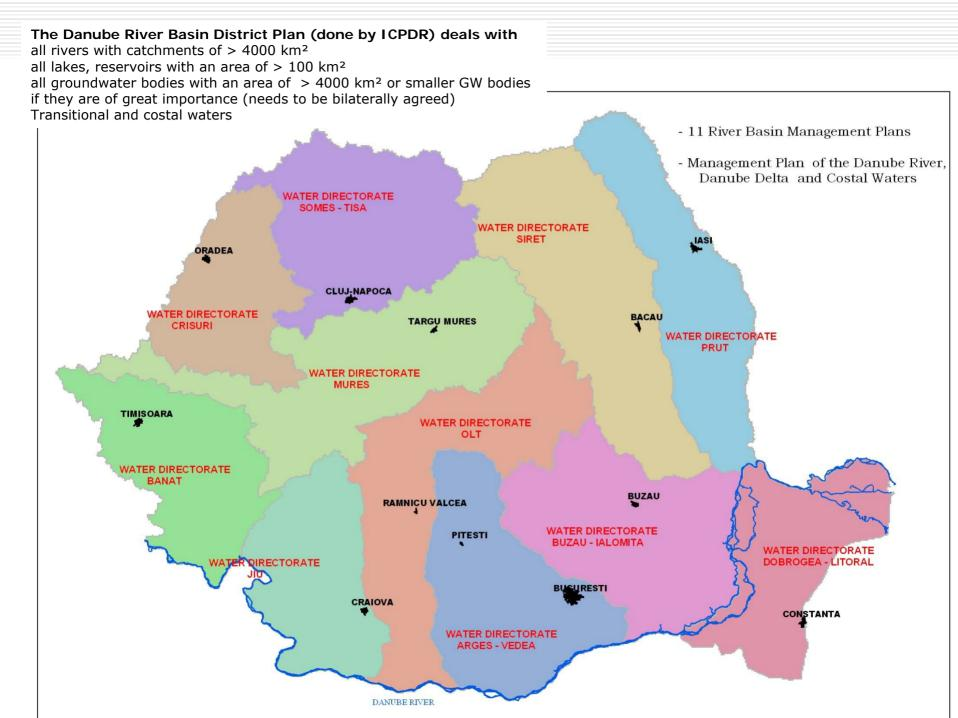
National Administration "Apele Romane"

BIOWETMAN - wetlands management and conservation INTERNATIONAL WORKSHOP INSTITUTE OF BIOLOGY BUCHAREST, ROMANIAN ACADEMY, 19 February 2009

# Water Framework Directive Revolutionary Elements

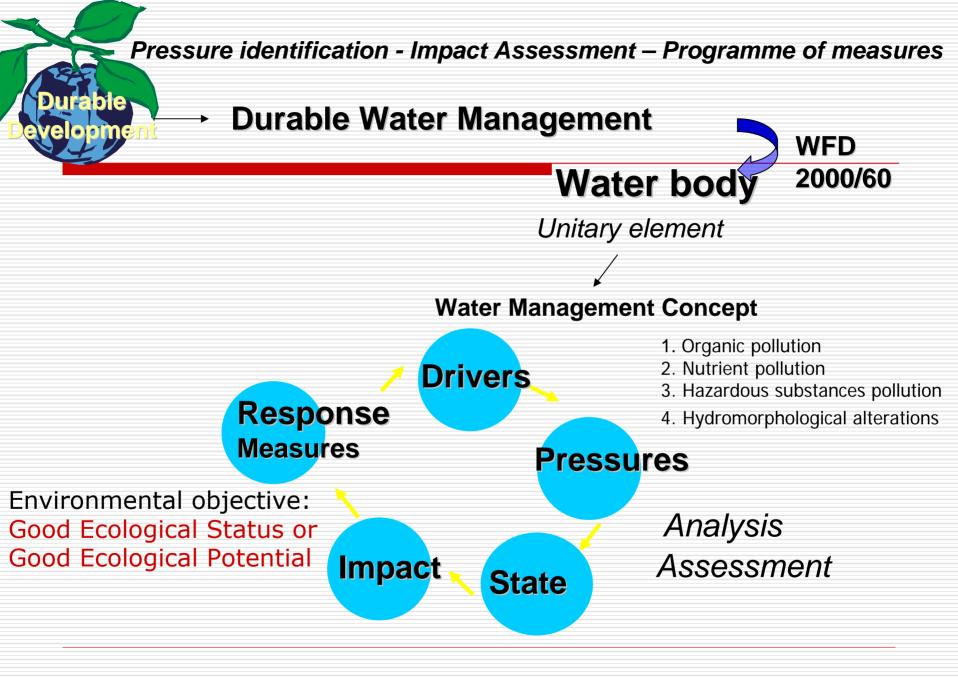
- River Basin Management Plan (ex. Rhine, Danube, Elbe, a.s.o.);
- The setting of the European-scale common objective of "good status";
- Defining of lower environmental objectives for heavily modified and artificial water bodies;
- Combined approach of emission controls and water quality standards, stressing the phasing out of priority hazardous substances;
- Including of the economic analysis in water management at basin level in order to estimate the most cost-effective combination of measures for water uses;
- Public participation in the development of river basin management plans encouraging active involvement of interested parties.

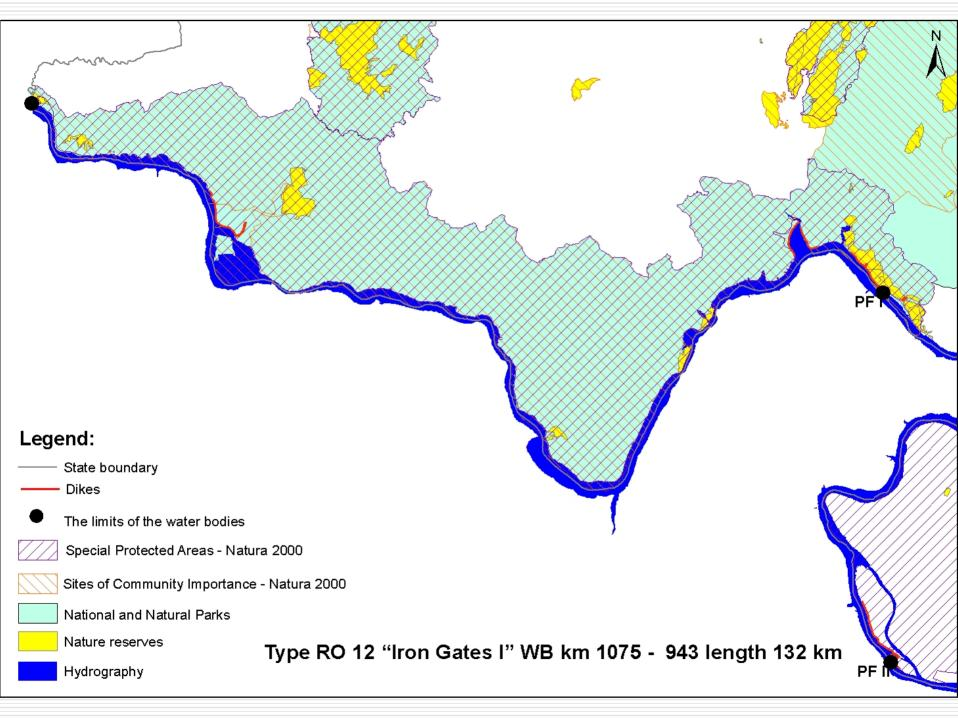


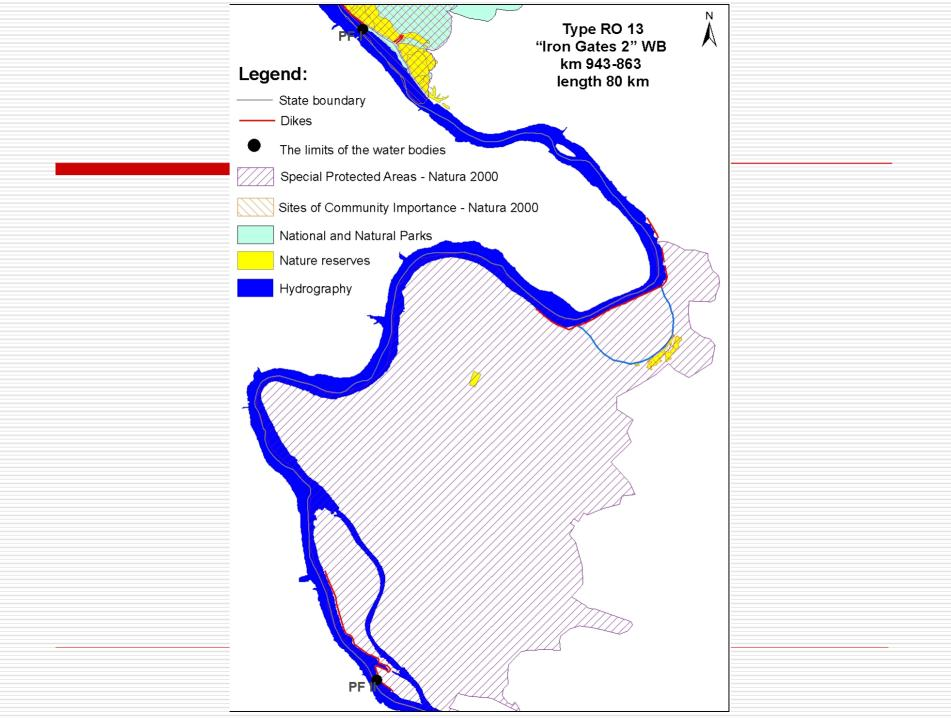


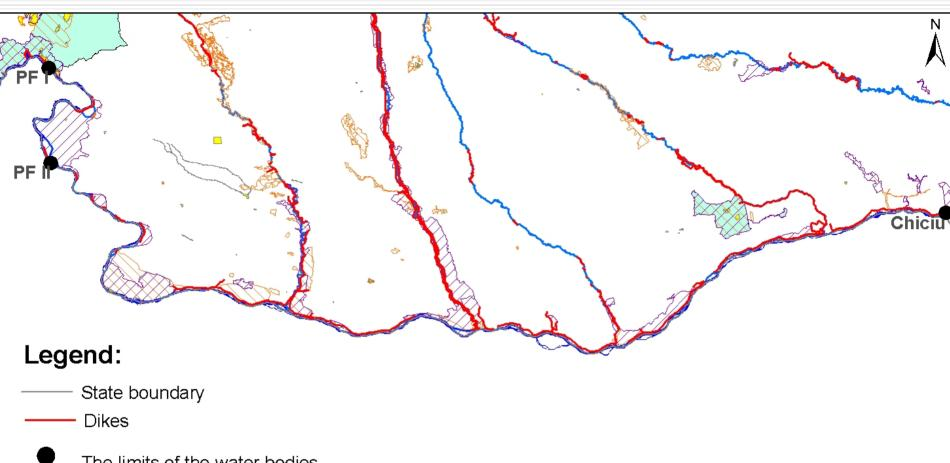
### River Basin Management Plan - 2009

- ☐ Characteristics of River Basin District
- Analysis of pressures and impacts
- Identification and mapping of protected areas
- Monitoring networks and programmes
- Establishing the environmental objectives
- Economic analysis of water uses
- ☐ Programme of measures
- Summary of public participation
- List of competent authorities
- Contact points and the procedures for obtaining the background documentation and information referred to in Article 14(1) and in particular details of the control measures in accordance with Article 11(3)(g) and 11(3)(i) and of the actual monitoring data gathered in accordance with Article 8 and Annex V.









The limits of the water bodies

Special Protected Areas - Natura 2000

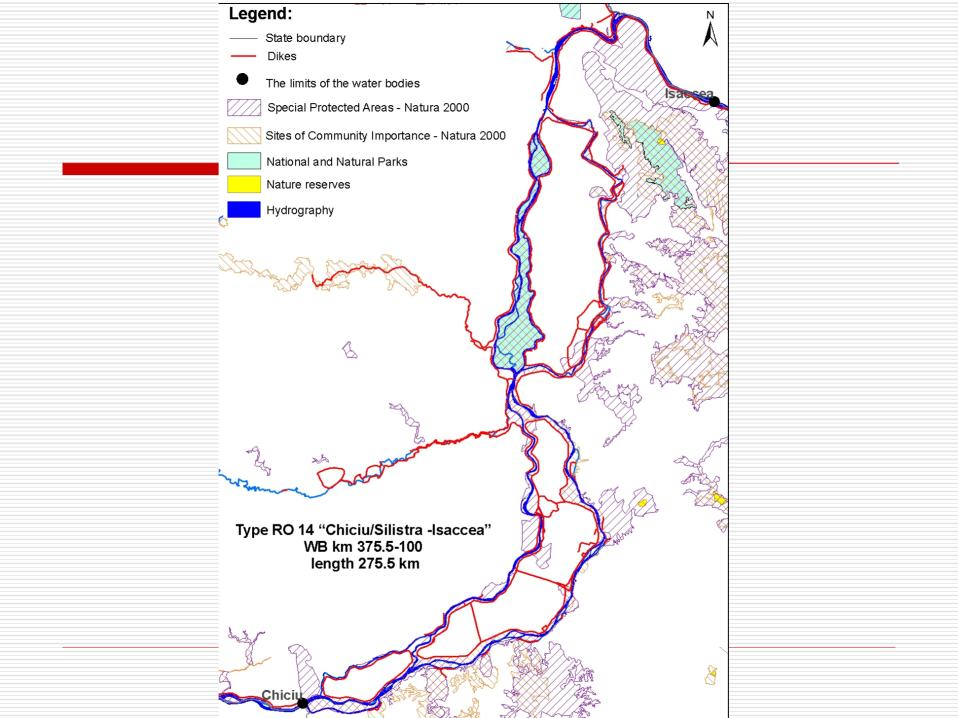
Sites of Community Importance - Natura 2000

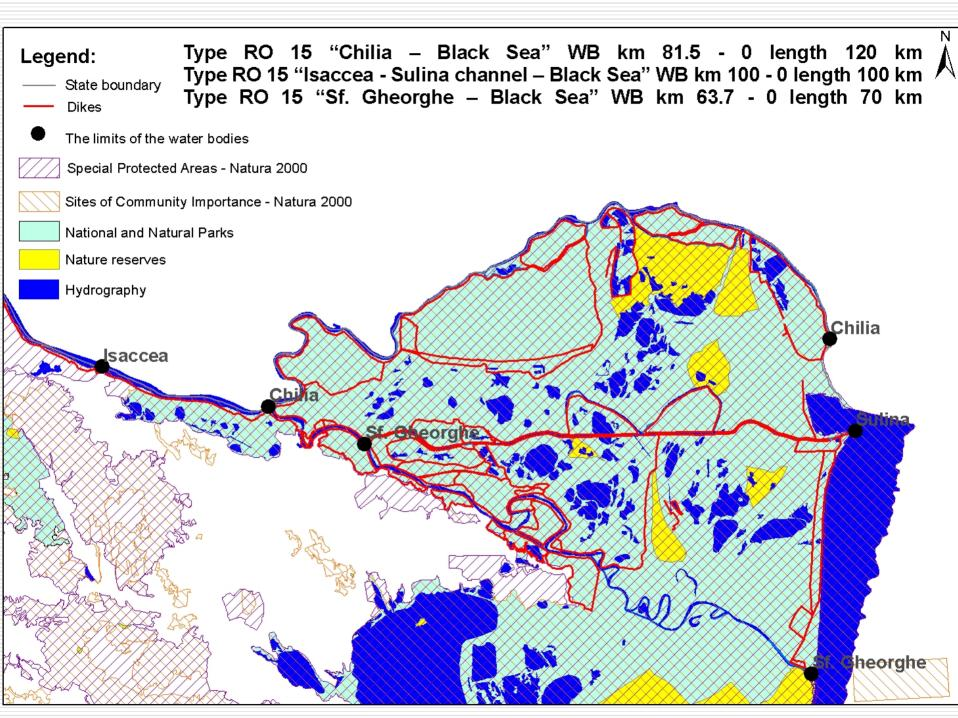
National and Natural Parks

Nature reserves

Hydrography

Type RO 13 "Iron Gates 2 – Chiciu/Silistra" WB km 863-375.5 length 487.5 km





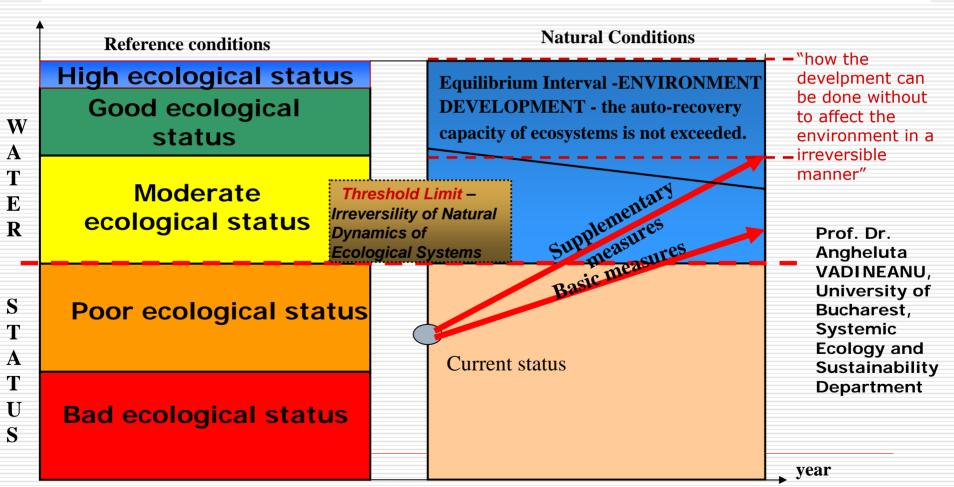
•Biological quality elements: Phytoplankton, Macrophytes and phytobenthos, Benthic invertebrate fauna, Fish fauna

•Physico-chemical quality elements: General conditions, Specific synthetic pollutants,

Specific non synthetic pollutants

•Hydromorphological quality elements: Hydrological regime, River continuity,

Morphological conditions



Reference year

2015

### Hydro-morphological pressures on the Danube River

□ Transversal river works: Dams, reservoirs – IRON GATES I AND II

Effect: on the flow downstream reservoir

and biota



Longitudinal river works:

Embankments along the Romanian reach of the Danube

**Effect**: on lateral connectivity, the foodplain vegetation and spawning habitat



# Hydro-morphological pressures on the Danube River

■ Longitudinal river works: Banks regulation / consolidation works along the Romanian reach of the Danube

**Effect**: on river longitudinal profile, on substrate structure and biota

Navigation channel along the Danube

Effect: on bed stability and

biota





## Concepts of River Ecology (ICPDR vision)


#### Connection wetlands/floodplains

- multidimensional landscape systems
- highly dynamic nature
- disturbances key element
- complex connectivity conditions
- heterogeneous habitat complex
- shifting mosaic, steady state
- outstanding high biodiversity

multi-dimensional nature

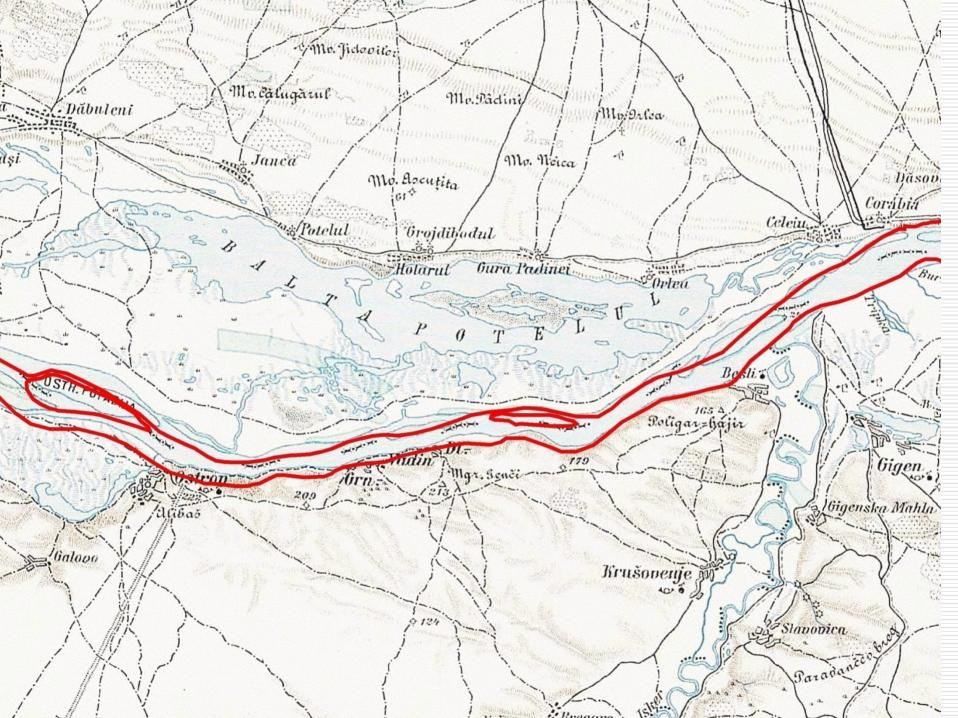
## **Connectivity / dynamics**

Source: The Danube Delta National Institute for Research and Development, Tulcea, Romania

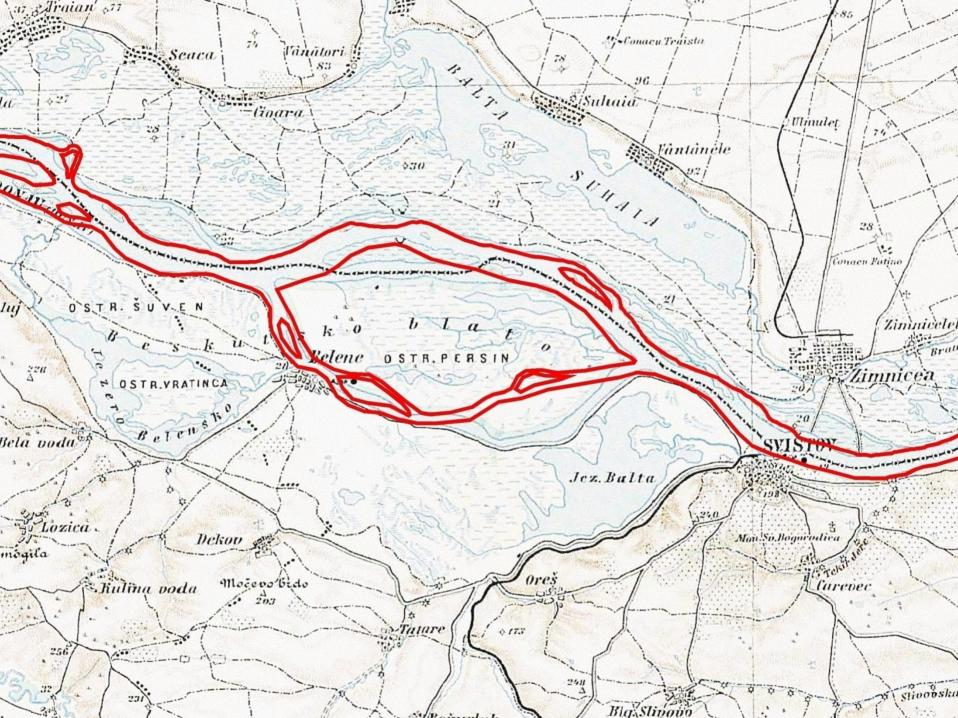


Conacu Grecesti Satu Nou Goicea-Catane! Carcota Măceșu de Sammanuillemanne Satu Nou Sammer Collins Collins Hoarca Plosca Mgr lui Cenuza Bistretu Mgr. Boang Gentoaia Carna Sapata BISTREZU Măceșu d'. j. B. CARNA ÷26 B. NASTA Nedeia Gighera Zapali Labec 5 Dl. Cibr 009 DONAU (DUNAY) 175 A -Kozloduj 1040 Cibr varos Hiler Bajir Ignatijevo 950 Kule mach. Mara badžaki A Kalugermach Botovo Razgrad mach: Motlin Omer mach I hrumovo Dušilnica (Dervis mach)





Satu Nou mgi. Ogeloaia Seacade Camp Catane! Tunari Noui Carcota Negotu Piscu Nou 10 Hoarca San Plosca ⊋Piscu +j40 Bistretu Gentoaia Rastu Ghidiciu ( D 6 29 C B. RASTU Sa Nebuna DLLinevo (Lom palanka) 192 . . . . . Labec 5 Nikolajeno Aligina mach Cučan oGrn. Linevo 16 olinci Kalen potok Kovačica S Momin brody Digosepci 175 A Cibr varos Ignatijeno Kule mach. Mara budžaki o Kaluger mach Klüčovamach. Botovo Ho Tirivodol Mokres Razgrad mach Vlaška-Omer mach & Krumovo ka mach / - mach Dusilnica Busilnica



# Measures to reduce hydro-morphological pressures

#### A. Restoration of natural landscape

#### A1. Longitudinal connectivity

- carrying out some fish paths / fish ladders for obstacles with the height greater than 40 cm. The fish paths should be done only on river reaches where migratory species (sturgeon) are living.
- □ Iron Gates Feasibility study should be done in order to find a solution for a fish migration aid (ICPDR is helping Romania in finding funds)

#### Possible measure to assure fish migration



# Measures to reduce hydro-morphological pressures

#### A. Restoration of natural landscape

<b>A A</b>		connectivity	
11 - 1	LATARAL	COMMONTHUIT	<b>.</b> .
$H_{I}$	IAIEIAI		v
<i>,</i> .—.	<b>Latola</b>		7
			_

- restoration of wetlands;
- restoring meanders / secondary channels;
- removal or reallocation of dikes on short river reaches;
- banks renaturation / improvement of the bank and bed structure;
- stopping the economical activities in the floodplain and restoration of relief;
- □ Restoration of river floodplain relation (flooding).

#### **Economic Benefits of Wetlands**

- Wetlands are multifunctional systems and offer multifunctional solutions
- Drinking water quality
- Flood control
- Cleaning the water
- Fisheries
- Recreation
- Wildlife Habitat
- Other Commercial Benefits



#### AMENAJARE AGRICOLĂ ABANDONATĂ ÎN DELTA DUNĂRII Abandoned agricultural polder in the Danube Delta before restoration



## BIOLOGICAL FILTERING CAPACITY OF THE PALUSTRIAN AND AQUATIC VEGETATION



## CONTROL FISHING RESULTS IN RESTORED AREAS INDICATES THE PRESENCE OF BOTH REPRODUCERS AND YOUNG FISHES



# Measures to reduce the effect of embankments (Driver: flood protection, urbanization, agriculture)

☐ The measures proposed within the Danube
Basin Management Plan are the measures
proposed in the study "Ecological and
Economical Re-dimensioning of Romanian
Sector of Lower Danube" done by The Danube
Delta National Institute for Research and
Development, Tulcea, Romania

# Measures to reduce the effect of bank consolidation and dredging activities (Driver: navigation)

The measures proposed within the Danube
Basin Management Plan are the measures
proposed within the ICPDR - Joint Statement
on Guiding Principles for the Development of
Inland Navigation and Environmental
Protection in the Danube River Basin



# THANK YOU FOR YOUR ATTENTION!

